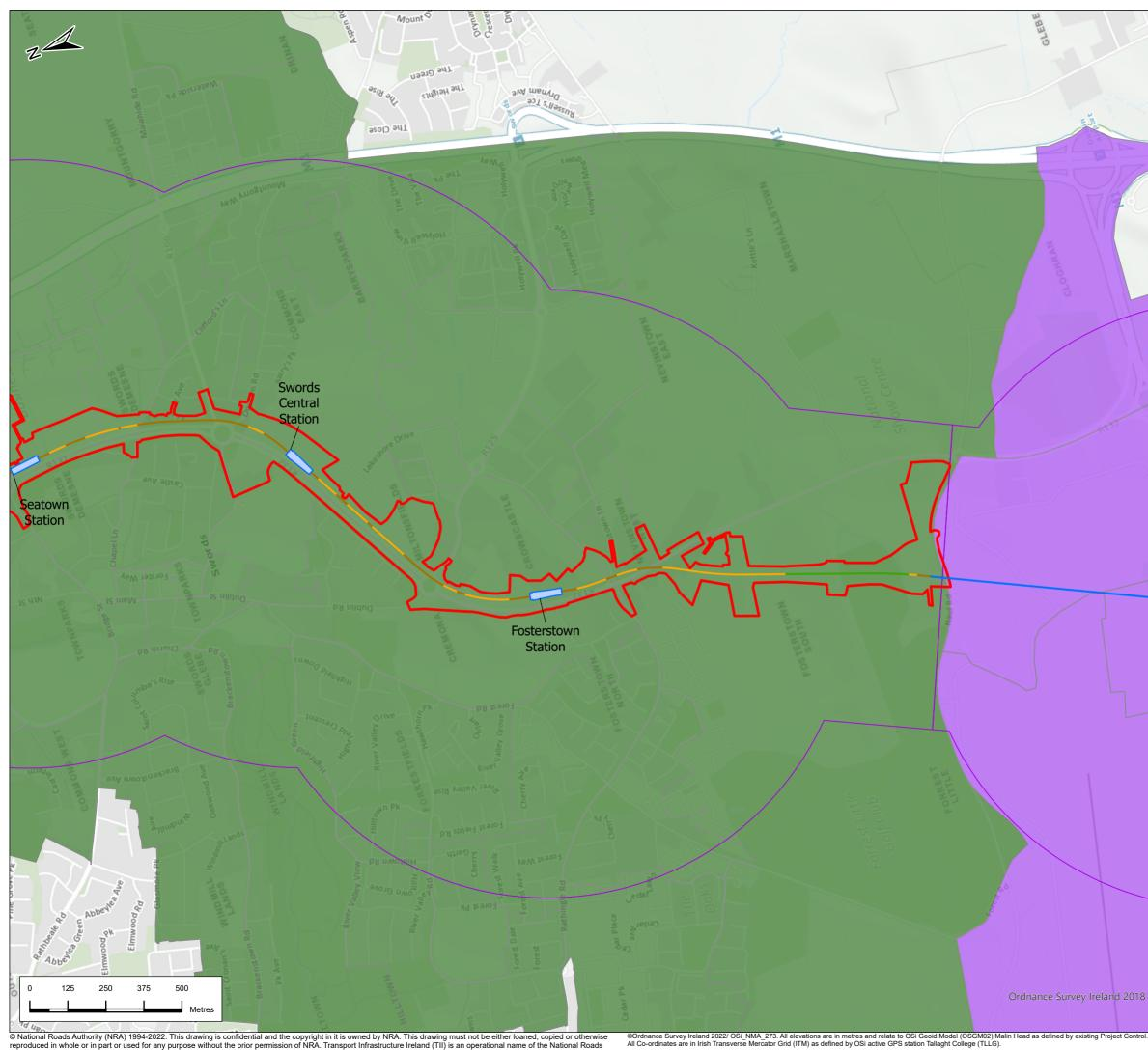


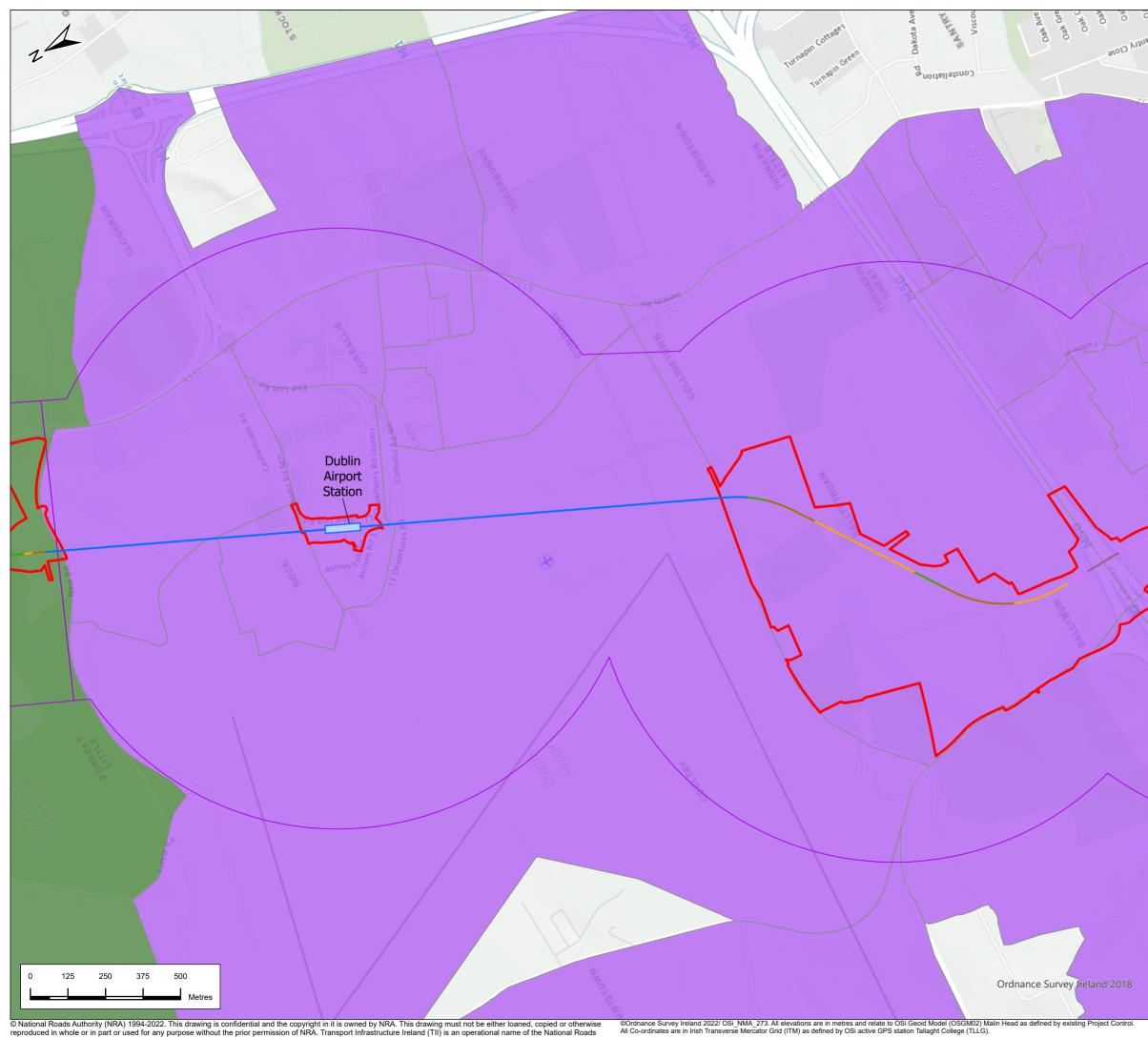
_									
		Leg	end						
ſ	A	Alignment							
0	_	Cut & Cover							
	_	Retained Cut							
	_	Surface							
	_	Viaduct							
		Station Locations							
1	ſ	Project Boundary							
	Study Area								
	Workplace Zones								
			Section 1						
				1					
	Donabate								
	Malahide								
	NI France								
	4	*+*	Comment of the second	8/					
-	4	1	Dublin						
			Ordnance	e Sur	vey lı	elanc 2018			
	P03	5/8/22	Final Issue	FND	RH	RH	NC		
	Rev.	Date	Purpose of revision D	rawn C	Check'd	Rev'd	Appr'd		
			JACOBS IDOM						
	Clier	t							
			Bonneagar lompair Éireann Transport Infrastructure Ireland						
	Proje	ect	METROLI	N	<				
	Draw	ring Title	Figure 11.3 Workplace Zon	ies					
			in the Study Area Sheet 1 of 7						
		ving Status	FINAL	,					
		e @ A3 bs No. it No.	1:12,000 32108600		DO N	IOT SO	CALE		
/		ving No.	ML1-JAI-EIA-ROUT_XX-DR-Y-12	011			<sup>Rev</sup> P03		

This drawing is not to be used in whole in or part other than for the intended purpose and project as defined on this drawing. Refer to the contract for full terms and conditions. os in the Study Area and



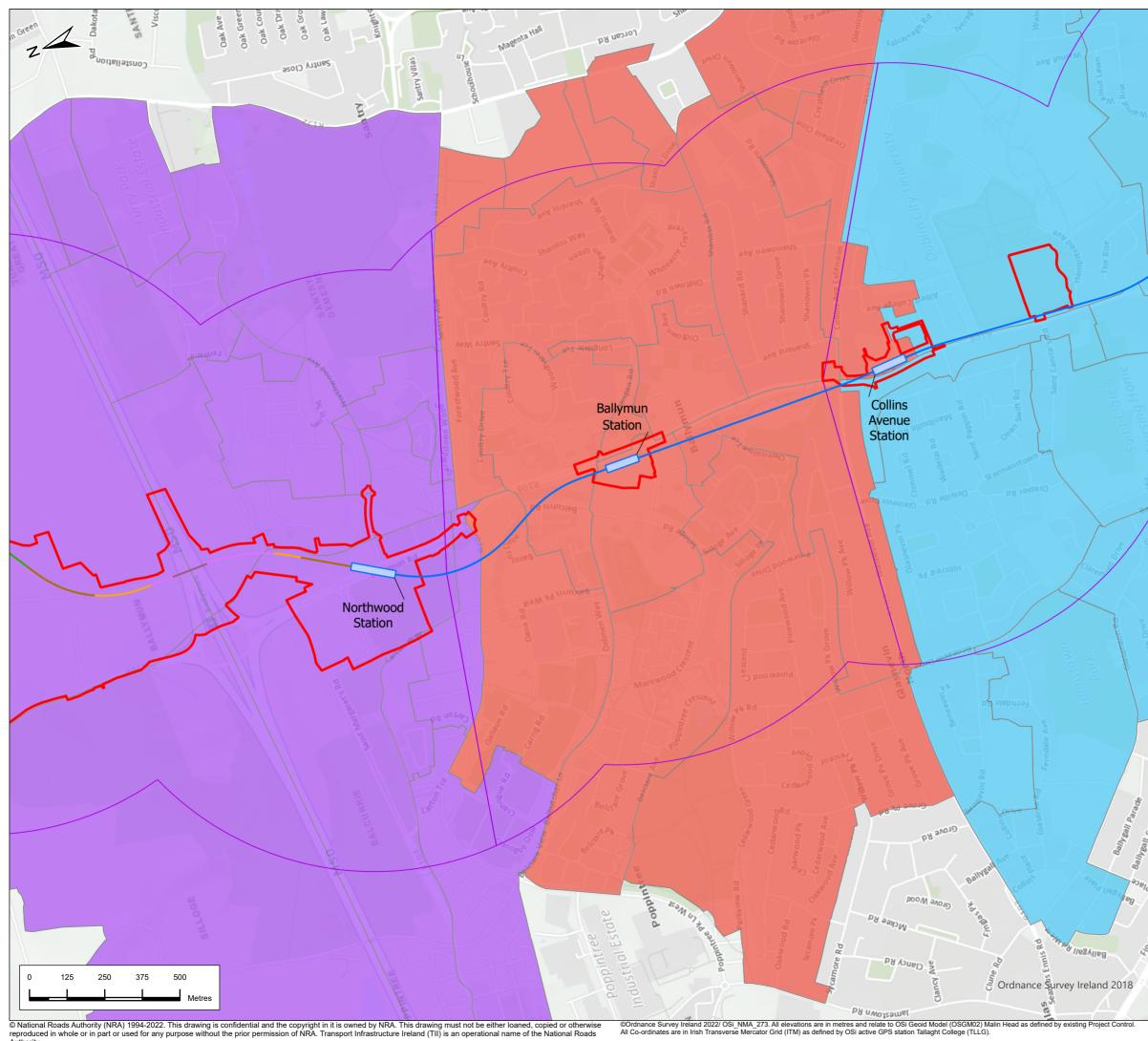
2		j <b>end</b> ment					
-		- Cut & Cover					
1	Retained Cut						
	Surface						
	Tunnel						
	Station Locations						
		Project Boundary					
	Study Area						
	Workplace Zones Section 1						
	Section 2 & 3						
$\left[ \right]$	J	Donabate					
K		Donabate					
te ku		M2 Malahide					
stlemoa							
Ca	13	NI Line					
The second secon							
	Dublin						
ROCK	-1.111	Ordnance Survey Ireland					
~	/	2018					
	P03 5/8/22 Rev. Date	Final Issue FND RH NC   Purpose of revision Drawn Check'd Rev'd Appr'd					
		JACOBS					
	Client						
	Bonnegar lompar Éreann						
	Project METROLINK						
	Drawing Title						
		Figure 11.3 Workplace Zones in the Study Area					
	Drawing Status FINAL						
	Scale @ A3 Jacobs No. Client No.	1:12,000 DO NOT SCALE 32108600					
	Drawing No.	ML1-JAI-EIA-ROUT_XX-DR-Y-12012					
		not to be used in whole in or part other than for the intended purpose defined on this drawing. Refer to the contract for full terms and conditions.					

hin\Data\Ti\Sustainable Solutions\Metro North\11 - Mannin\Working\FIAB Drawings\CH 11 - Fin 11 3 Workplace Zones in the Study Area and



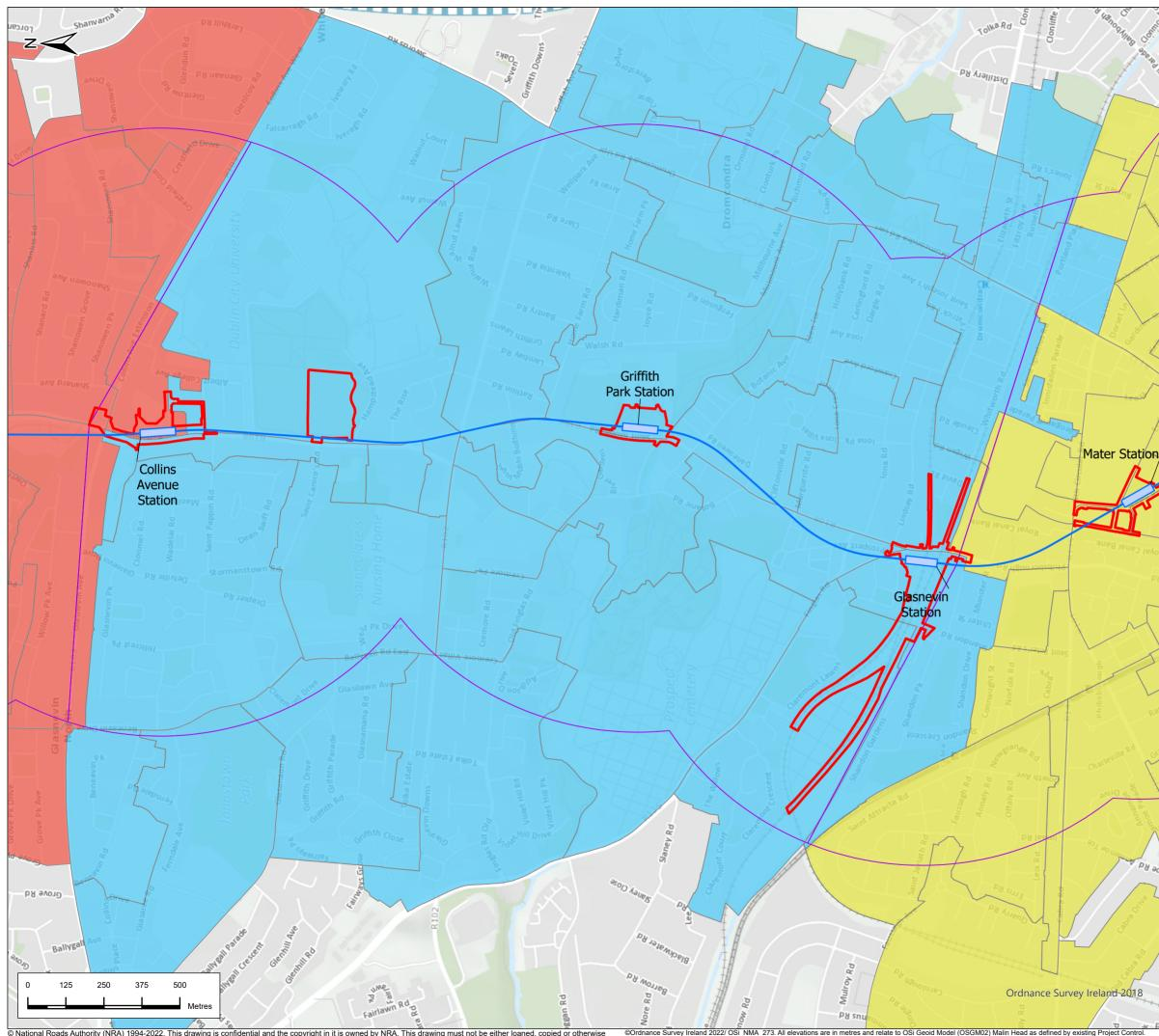
-								
Ö	Le	gend						
		ment						
	,gri	- Cut & Cover						
CIN		- Incline						
		- Retained Cut						
		- Surface						
		- Tunnel						
		- Viaduct						
	Station Locations							
		Project Boundary						
		Study Area						
	Work	place Zones						
		Section 1						
F		Section 2 & 3						
Ż	-	Donabate						
	~~	M2 Malahide						
	5							
~	13							
-	NI1 AT THE WE WE WE							
2								
2	Dublin							
	Ordnance Survey Ireland							
1	1	2018						
	P03 5/8/22 Rev. Date	Final Issue FND RH RH NC   Purpose of revision Drawn Check'd Rev'd Appr'd						
		JACOBS						
		MOQI						
	Client							
		Bonneagar Iompair Éireann						
	Project							
		METROLINK						
	Drawing Title	Figure 11.3 Workplace Zones						
H	in the Study Area Sheet 3 of 7							
	Drawing Statu	s FINAL						
	Scale @ A3 Jacobs No. Client No.	1:12,000 DO NOT SCALE 32108600						
	Drawing No.	ML1-JAI-EIA-ROUT_XX-DR-Y-12013						
		is not to be used in whole in or part other than for the intended purpose is defined on this drawing. Refer to the contract for full terms and conditions.						

\JI\Sustainable Solutions\Metro North\11 - Mapping\Working\EIAR\_Drawings\CH 11 - Fig 11.3 Workplace Zones in the Study Area.aprx



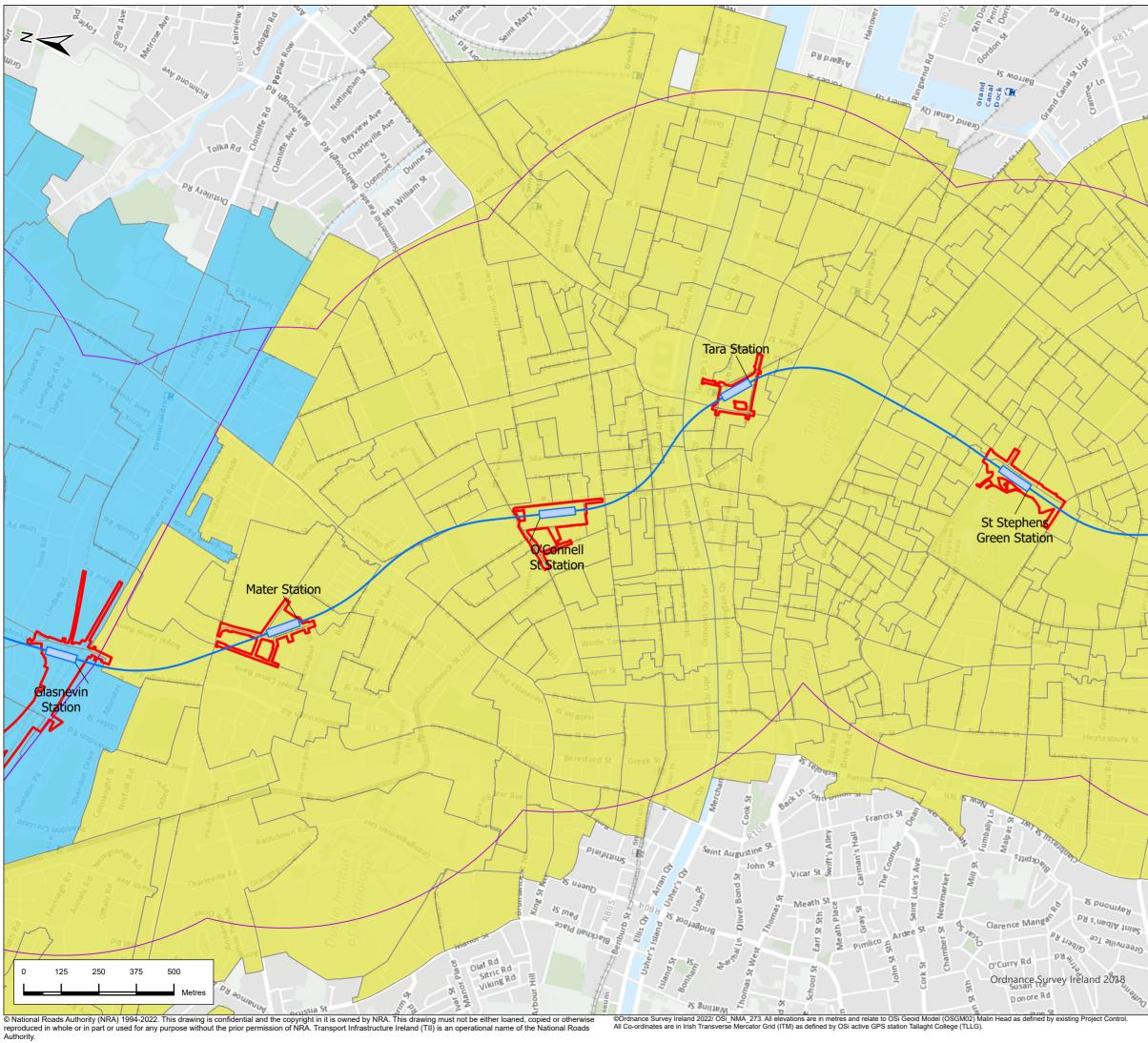
	Leq	end					
	Alignm						
-		Cut & Cover					
Vem-		Incline					
		Retained Cut					
s							
-1		Surface					
		Tunnel					
		Viaduct					
		Station Locations					
		Project Boundary					
5		Study Area					
	Workp	lace Zones					
		Section 2 & 3					
		Section 4A					
IOF I		Section 4B					
bui	4	De	nal	hat	5		
Jurs			па	Dat	e		
Λ <del>Ζ</del>		Ma	ila	hid	•		
Net	sor	M2	1		C		
1	2	A - #1	t	4			
	13	HT	+			۲	
Guer			×	+ #1	57		
A	and the second of the second o						
arade	4-4	Dublin					
rive set P	- HALL - HILL -						
Hith D		Ordnar	nce Su	irvey l	reland 2018		
, in c				<u>(</u> )			
4	P03 5/8/22 Rev. Date	Final Issue Purpose of revision	FND Drawn	RH Check'd	RH Rev'd	NC Appr'd	
	I	JACOBS		1	1		
		IDOM					
	Client						
<sup>arade</sup> cent	Project	Bonneagar Iompair Éireann Transport Infrastructure Ireland					
BallyBall Crescent	riojeci	METROL	N	Κ			
Ballye	Drawing Title Figure 11.3 Workplace Zones in the Study Area						
elas place							
8 19		Sheet 4 of 7					
las Ro	Drawing Status Scale @ A3	FINAL		100			
Fine	Jacobs No. Client No.	1:12,000 32108600			1013		
8	Drawing No.	ML1-JAI-EIA-ROUT_XX-DR-Y-	12014	ļ		Rev P03	
$\wedge$	This drawing is	not to be used in whole in or part other than for	the inte	nded pu	rpose	. 00	

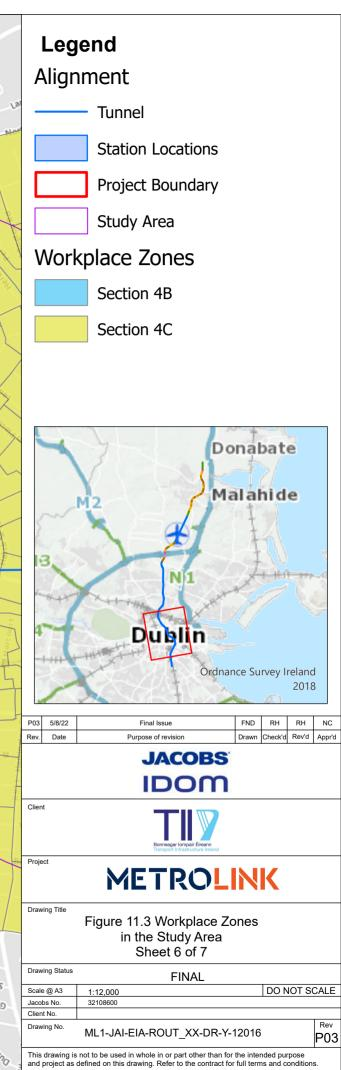
1 - Manping\Working\EIAB Drawings\CH 11 - Fig 11 3 Workplace Zones in the Study Area and

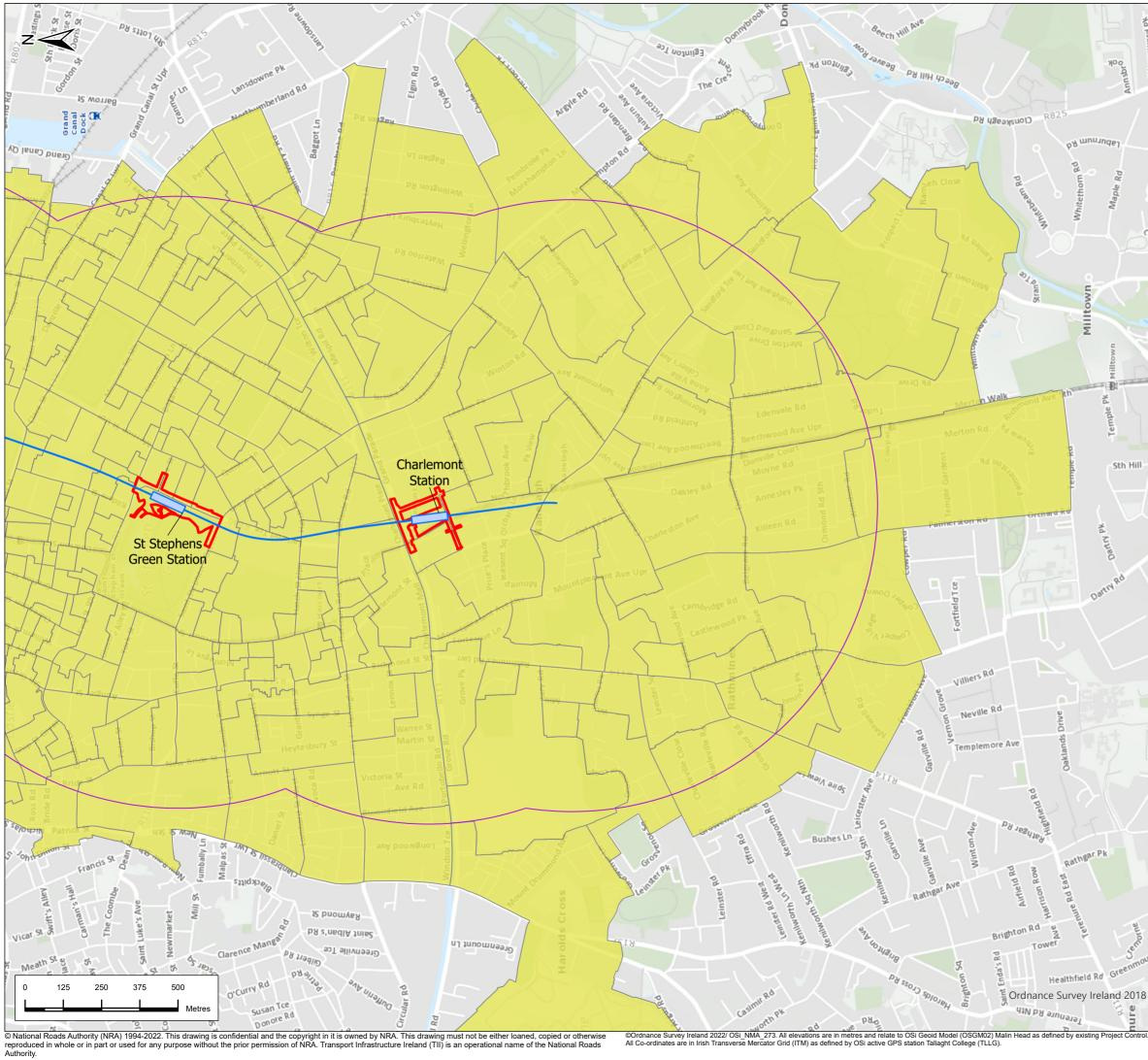


©Ordnance Survey Ireland 2022/OSI, NMA, 273. All elevations are in metres and relate to OSi Geoid Model (OSGM02) Malin All Co-ordinates are in Irish Transverse Mercator Grid (ITM) as defined by OSi active GPS station Tallaght College (TLLG).









©Ordnance Survey Ireland 2022/ OSI\_NMA\_273. All elevations are in metres and relate to OSi Geoid Model (OSGM02) M All Co-ordinates are in Irish Transverse Mercator Grid (ITM) as defined by OSi active GPS station Tallaght College (TLLG).

